

## WATER SNAPSHOT



**APRIL 2023** 

#### **THE GOOD NEWS**

Historic Precipitation & SWE

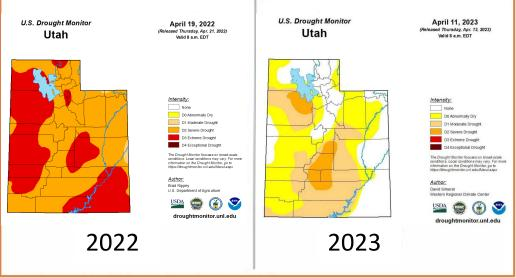
#### THE BAD NEWS

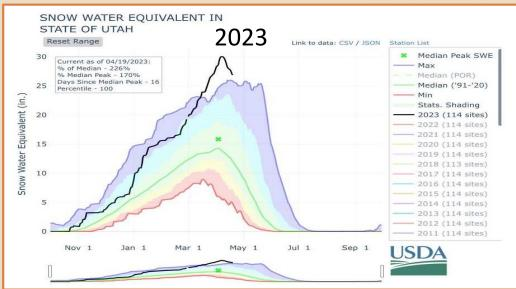
#### WHAT IT MEANS

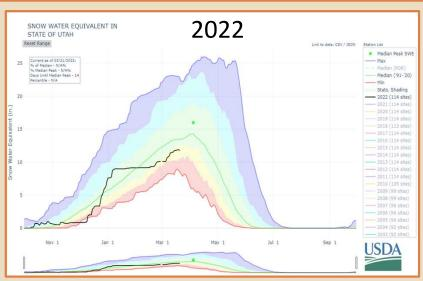
Delay Landscape Irrigation

#### **LEVEL 2 MANDATORY** WATER CONSERVATION

For More Info Visit Our Website





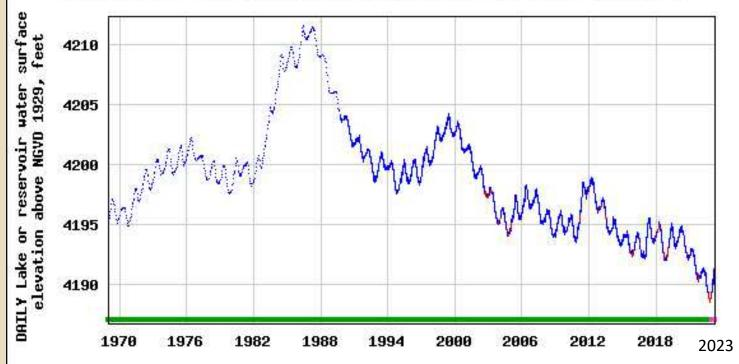


Graphics Sourced From Utah Division of Water Resources Website For More Information On Current Statewide Drought Conditions Please Visit The UDWR Website: www.water.Utah.gov



# **≥USGS**

### USGS 10010000 GREAT SALT LAKE AT SALTAIR BOAT HARBOR, UT



- Daily mean lake or reservoir water surface elevation above ngvd 1929
- Estimated daily mean lake or reservoir water surface elevation above ngw
- Period of approved data
- Period of provisional data

### THANK YOU FOR CONTINUED WATER CONSERVATION

Your response to extreme drought conditions the last two years has been incredible. Collectively, the reductions in water use have been instrumental in avoiding more extreme economic & environmental consequences.

Abundant snowpack from this winter has been beyond even our most optimistic projections. When this snow melts, it will provide much needed relief by filling critical reservoirs & recharging aguifers.

However, despite one winter of great snow, multiple years of drought are still impacting our water supply. Any water we save this year will put us in a stronger position next year & increase the opportunity to get more water to Great Salt Lake which benefits everyone in the valley